
national river recreation database nationalriversproject.com

july 19, 2015 risa shimoda, marina j. metes river management society How many good canoeing streams are near where I'll be moving next year?

Are they included in the 'water trails' I hear about?





Maps and GIS Mapping Files - Wild and Scenic Rivers www.rivers.gov/mapping-gis.php ▼

This page contains maps for the National **Wild and Scenic Rivers** System. Here, you ... Q: Does the GIS **data** include the recent (April 2009) designations? Yes.

Rivers: Nationwide Rivers Inventory - National Park Service

www.nps.gov/ncrc/programs/rtca/nri/ ▼ U.S. National Park Service ▼ Aug 19, 2011 - Download NRI GIS Data. Alaska NRI GIS ... UPDATED OR NRI Data · Puerto Rico ... Potential Classification | Wild and Scenic Rivers System

National Cadastral Data - U.S. Fish and Wildlife Service

www.fws.gov/.../Data/CadastralD... ▼ United States Fish and Wildlife Set The intended application of these data layers is as a cadastral framework for ... Wilderness and Wild & Scenic Rivers, that occur on USFWS managed land.

[PDF] Wild and Scenic Rivers Suitability Report - Bureau of Lan.

www.blm.gov/.../BLM_CFO_... ▼ United States Bureau of Land Manager Nov 13, 2013 - eligibility phase of a **Wild and Scenic River** evaluation as part resource 3 Suitability Criteria-Based **Data** and Determinations .

[PDF] Wild and Scenic River Spatial Data Standard Revision

www.blm.gov/.../ib-or-2013-... ▼ United States Bureau of Land Manage No. 2013 - (OR/WA) spatial data standard for Wild and Scenic Rivers (WST data standard defines how this type of data is to be captured in a ...

IM No. UT 2009-033 - Wild and Scenic River GIS Data.

www.blm.gov/.../im_no__ut_... ▼ United States Bureau of Land Manage Mar 4, 2011 - Purpose: The purpose of this Instruction Memorandum (IM) is to

How many designated 'Wild' river miles are in the Northeast?





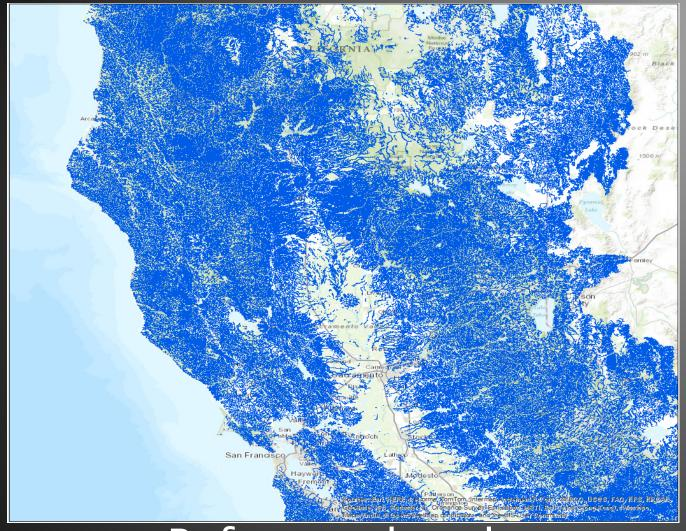
Resource that provides comprehensive river recreation and management information useful to resource managers and interested publics.

Searchable attributes.

Link to website

River Access Sites	River Trips		
Site Name	Section Name	Trip Length	
Rive Name	River Name	Management	
Access Site Management	Upstream & Downstream Points	Wild and Scenic	
Parking	State 1/2	Whitewater	
Access Type	Description	Water Trail	
River Mile	Section ID	Link to AW	
Put-in / Take-out	Regulations	Link to website	
Fee	Fishing		
Restrooms	Camping		
Restrictions	Difficulty		
Emergency Access	Outliers in Difficulty		
Observation Area	Permit Information		

Miles



Referenced to the USGS National Hydrography Dataset (NHD)

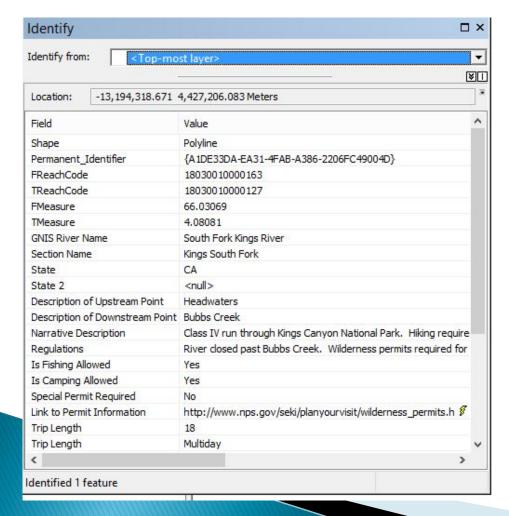
create unique IDs...


Create river segment 'line events' using the Upstream access point and Downstream access point with the HEM (Hydrography Event Management) tool.

- Link points and segments with descriptive attributes to the NHD
- Connect tables to store info like the source of imported data, date of creation, link to management plan.

and unique segments.

NRRD descriptive attributes are linked to the NHD via a unique Permanent ID.





invite. translate...

- Invite data partners with geodatabases to join the fun!
- Translate / map to NRRD standard with NHD HEM tool and ArcGIS Append tool: save for updates
- Create a "Section ID" for access points and river sections
- Conduct QA/QC

NRRD Data Donation

Data Partner

NRRD

Import data

Match to standard

HEM: Create Line Events

QA/QC

Join NHD attributes from river segments to access points

Final line and point database

...translate.

Mapping attributes to NRRD standard with Append tool:

Data Partner							
Unique ID	State	Ownership	Name	Put-in	Takeout	Reach Leader	Hazards
ABC-001	NJ	City	Joe's Park	Y	N		
ABC-002	NJ	County	Maurice Marina	Y	Y		
NRRD Standar	d						
Unique ID	State	Managing Agency	Name	Upstream Access	Downstream Access	Wild & Scenic	
ABC-001	NJ	City	Joe's Park	Y	N	<null></null>	
ABC-002	NJ	County	Maurice Marina	Y	Y	<null></null>	

test progressively less familiar data.

- Data standard developed
- 'Internal' data National Park Service Wild and Scenic Rivers, Oregon BLM rivers
- University of Washington MS GIS Students
- Partners
 - State of Tennessee
 - Minnesota DNR
 - Bridger–Teton National Forest
- New Relationships (need to be dialed)

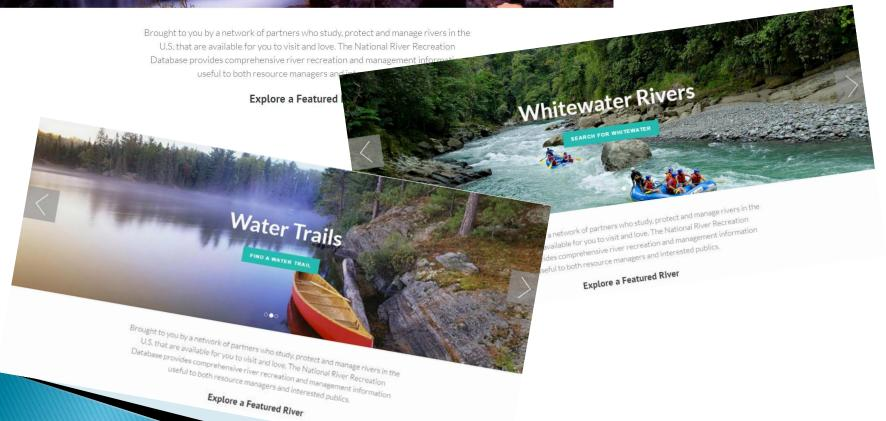
create a data collaborative.

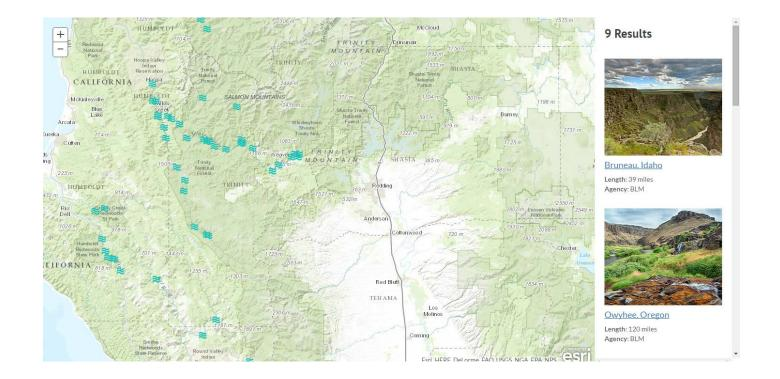
- Donors must have an incentive in order to:
 - translate (Append),
 - QA/QC,
 - upload and ...
 - update 'later'
- Are there models of crowd sourcing where donors commit to the integrity of the whole and a multi-year participation?
- Co-op: Donors kick into an escrow that offers mini-grants or awards annually (?!#\$?)

www.nationalriversproject.com

- 'Gateway' that links to authoritative sites
- Acknowledges authoritative vs. other contributed/crowd-sourced data
- Searchable for lay visitors by key attributes
- A place to shop for river experiences:
 - Water Trails (big assembly effort)
 - Whitewater Rivers (American Whitewater)
 - Wild and Scenic Rivers (rivers.gov web service)













Data Partners





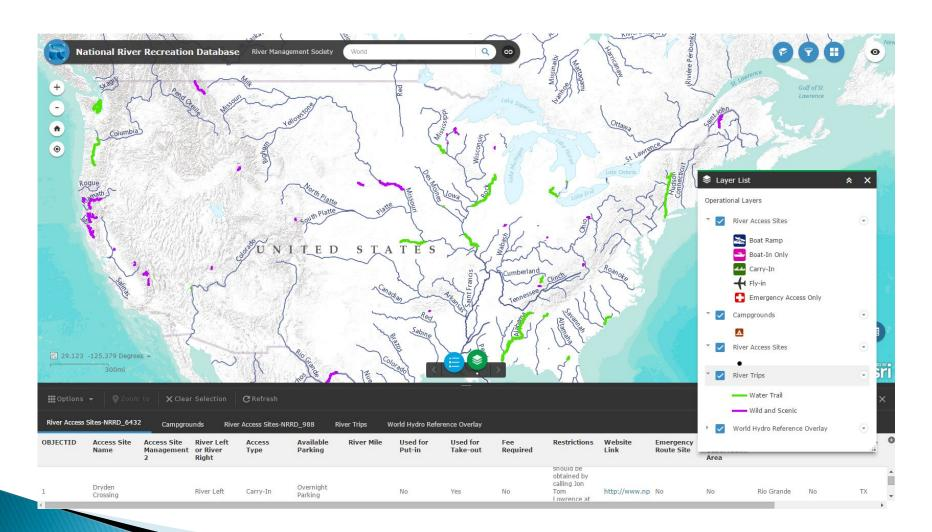








esri web app









About BLM

Land Records

Laws, Regulations,

Jobs

Policies Newsroom



Go





National BLM > OR/WA > Recreation > Roque River













Quick Links

The Rogue River

Medford District | Wild Roque | Explore! | Boating | Information | About Us

The Rogue River is located in southwestern Oregon and flows 215 miles from

Crater Lake to the Pacific Ocean. The 84 mile, Congressionally designated "National Wild and Scenic" portion of the Roque begins 7 miles west of Grants Pass and ends 11 miles east of Gold Beach.

NATIONAL **CONSERVATION** LANDS

The Rogue was one of the original eight rivers included in the Wild and Scenic Rivers Act of 1968. The Rogue National Wild and Scenic River is surrounded by forested mountains and rugged boulder and rock-lined banks. Check out the Rogue River Float Guide 🏗 (PDF) for more information on the Wild and Scenic Rogue River. See also the Wild Rogue Wilderness Area

Steelhead and salmon fishery, challenging whitewater, and extraordinary wildlife viewing opportunities have made the Roque a national treasure. Black bear, river otter, black-tail deer, bald eagles, osprey, Chinook salmon, great blue heron, water ouzel, and Canada geese are common wildlife seen along the Rogue River. Popular activities include: whitewater rafting, fishing, jet boat tours, scenic driving, hiking, picnicking, and sunbathing.



National Landscape Conservation System



Home

About

Our Work

The Watershed

Volunteer

Take Action

Special Events

Publications

Contact Us

Address

Huron River Watershed Council 1100 N. Main, Suite 210 Ann Arbor, MI 48104

Sign up	for email	lupdates:	
---------	-----------	-----------	--

Email Address:

Sign Up



partners.

National Hydrography Dataset









RMS Website: www.river-management.org

Risa Shimoda: executivedirector@river-management.org

Marina Metes: marmet1@umbc.edu