## How Central San Became A GIS-Centric Water Resources Agency

Carl Von Stetten GIS Analyst, Central San

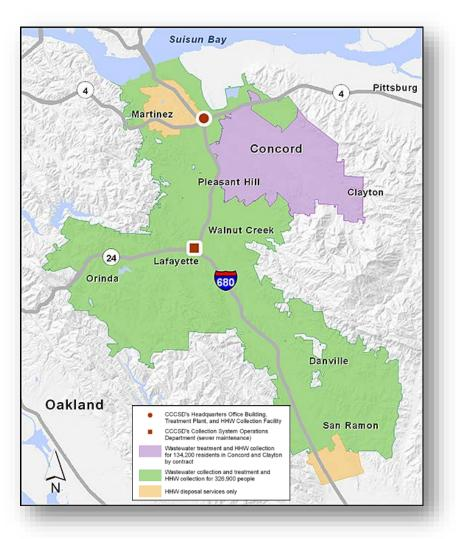
Esri User Conference Water Meeting July 9, 2017



#### Where is Central San?



AND THE R OF





## **Protecting Public Health and the Environment**

- Wastewater collection and treatment for 327,000 residents and business customers
- Wastewater treatment for 134,000 residents of the cities of Concord and Clayton
- Produce recycled water for irrigation and industrial use
- Household hazardous waste collection
- Contribute to environmental stewardship of the Sacramento/San Joaquin River Delta and San Francisco Bay
- Operation Statistics:
  - Treat average of 32 MGD (up to 53 MGD max permitted dry weather capacity)
  - 1,500 miles of gravity sewer pipelines
  - 22 miles of pressurized force main sewer pipelines
  - 19 pumping/lifting stations
  - Produce 550 million gallons per year of recycled water
  - Collect 2.1 million pounds per year of household hazardous waste



## Agenda

- Asset Management and GIS Past and Present
- Rebuilding the GIS
- Rebuilding the Asset Management System
- Adding Supporting Systems
- Enabling Risk-Based Asset Management





A look back to where we came from



### **Asset Management Evolution**

Prior to 2002	<ul> <li>Not condition-based</li> <li>Some preventative/prescriptive maintenance planning</li> <li>Sewer cleaning schedules set up based on past history and limited CCTV</li> <li>Minimal GIS support</li> </ul>
	<ul> <li>Condition-based</li> <li>District-wide CCTV inspection/assessment contracts</li> </ul>
2002-2016	• Identify and replace/rehabilitate most critical defective pipes, fine-tune cleaning schedules

• GIS tools used to visualize high CCTV scores and high-frequency cleaning

#### 2016 Onward

- Risk-based and long-term planning (20 year master plan, 100 year forecast)
- Plan asset replacements before end of lifecycle
- Requires lots of data: (GIS, maintenance history, CCTV and other condition assessments, hydraulic capacity model)



#### **Asset Management Systems Over the Years**



Collection System "SMMS" (custom Dbase III+)

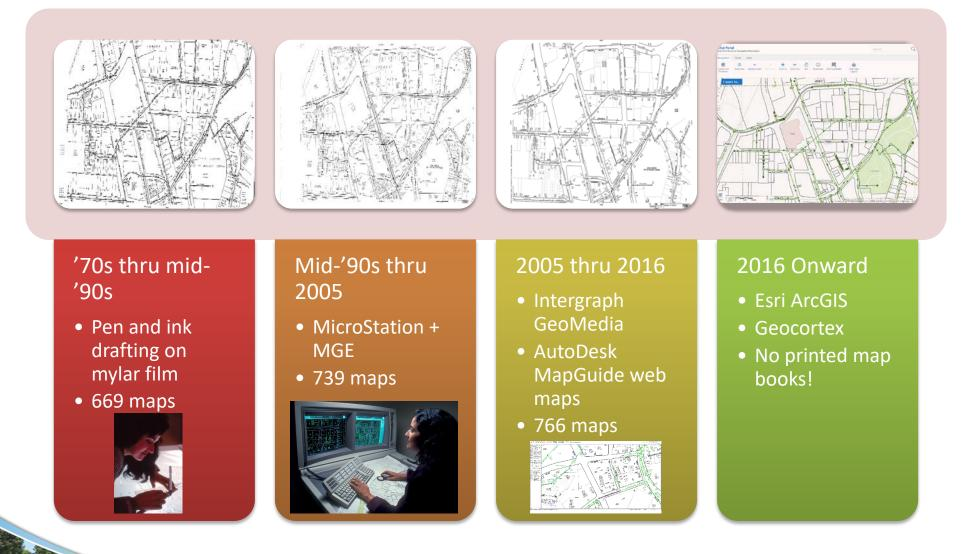
> Treatment Plant/Pumping Stations/Facilities Mainsaver CMMS

> > Collection System Sussex (Accela) CMMS

> > > Cityworks



## History of Mapping and GIS at Central San





#### What Should Our GIS-Centric Operation Look Like?

- □ GIS will be the single authoritative asset repository
- GIS data quality will be improved
- Custom programming will be reduced or eliminated
- Web GIS will run on any platform/browser
- Asset Management System (AMS) will integrate directly with GIS platform
- Maintenance crews will access AMS on mobile devices
- Enable risk-based long-term asset management





**Rebuilding the GIS** 



## **Esri ArcGIS Platform Selected**

- One unified industry-standard platform for desktop, web, and mobile applications
- Previous custom solutions could be replaced with already built-in functionality
- Large selection of industry partners for various applications related to asset management
- Latitude Geographics<sup>®</sup> Geocortex selected to simplify web application development



## **Migration to Esri ArcGIS Platform**

- Local Government Information Model (LGIM)
  - Customized to meet our needs
  - Also added numerous fields to support Cityworks
- Safe Software FME to massage/move most of the data
- Esri assisted with some FME process designs and migrating parcel data into LGIM Parcel Fabric
- Completed migration in June 2016



## Local Government Information Model (LGIM)

- Standard framework for data model consistency
- Improves data interoperability/sharing
- Pre-built maps and applications for desktop and web
- Attribute Assistant automates many tasks
- Support for parcel fabrics (topology) and geometric networks
- Updated regularly by Esri



#### Attribute Assistant Improves Accuracy and Efficiency

- Automated rule-based data input (71 rule methods available)
- Configure when the rules run (on create, attribute change, geometry change, or manual) and in what order (weight)
- Rules stored in attribute tables inside your geodatabase
- No programming required!!!



#### Attribute Assistant Central San Examples

- Assign globally unique "assetid" numbers (shared sequence) to assets
- Concatenate multiple fields into descriptive "FACILITYID" field for sewer/water point features
- Populate "FROMMH" and "TOMH" fields on sewer mains from FACILITYID of connected structures



## **Data Reviewer for Quality Control**

- Extension for ArcGIS Server/Desktop
- Rule-based data quality checking
  - Geometry
  - Geometric network/topology
  - Attribute values
  - Validate domains
- Esri provides "starter" rules for many of the LGIM feature data sets



### **GIS Data Management**

- Editing Environment
- Versioned
- Access limited to GIS staff

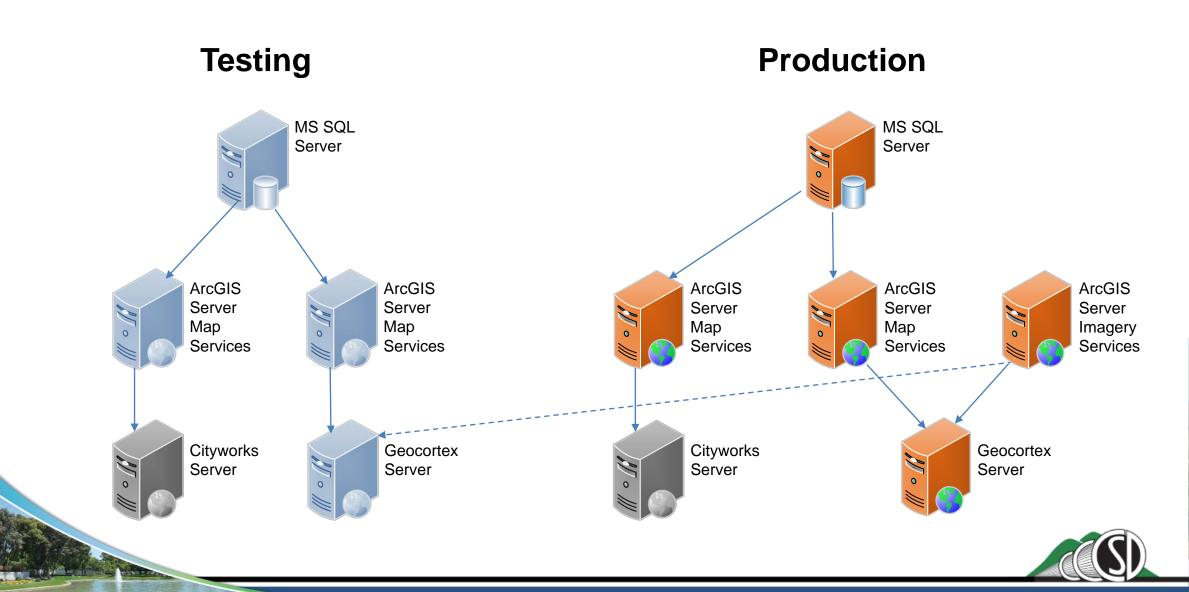
#### Production SDE Geodatbase

#### Published SDE Geodatabase

- For web maps and cartographic products
- Not versioned
- Sewer/Water/Parcel data refreshed on weeknights (FME Server processes)
- Read access for everyone



#### **Web GIS Architecture**



#### What Should Our GIS-Centric Operation Look Like?

- ✓ GIS will be the single authoritative asset repository
- ✓ GIS data quality will be improved
- Custom programming will be reduced or eliminated
- ✓ Web GIS will run on any platform/browser
- Asset Management System (AMS) will integrate directly with GIS platform
- Maintenance crews will access AMS on mobile devices
   Enable risk-based long-term asset management



#### **Becoming GIS-Centric**

#### **Rebuilding the Asset Management System**



## **Asset Management System Replacement**

- Central San chose to implement Cityworks by Azteca Systems
  - Leverages GIS map services for asset repository
  - Supports both horizontal assets (sewer collection/water distribution) and vertical assets (treatment plants, pumping stations, general facilities)
  - Web interface
  - Mobile apps (iOS, Android)



## **Cityworks Implementation**

- Hired Woolpert to assist with the implementation
- Met with stakeholders to configure Cityworks to our needs
- Facilitated LGIM schema changes to support Cityworks
- Designed geodatabase for treatment plant, pumping stations, general facilities assets

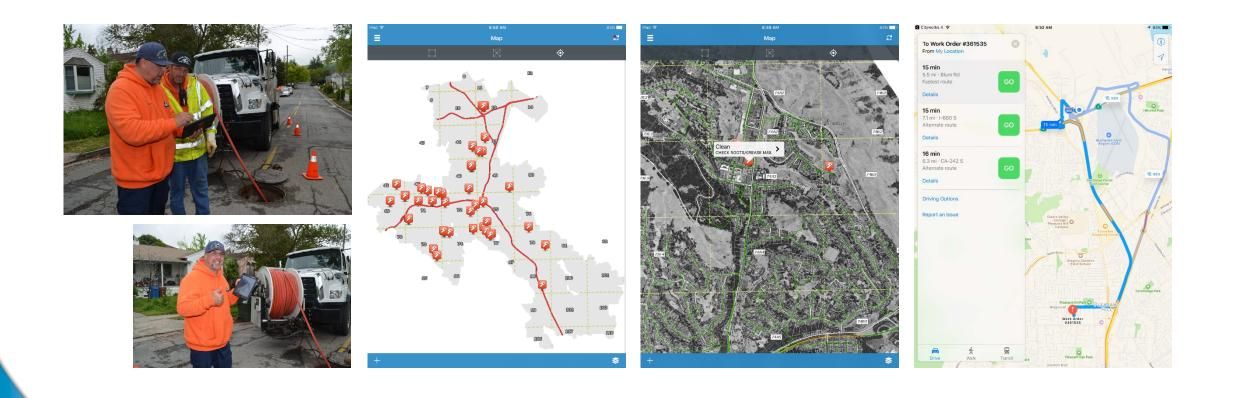


## **Collection System Implementation Completion**

- Collection System "go live" late September 2016
  - Data migration of historic sewer and fleet work orders
  - PM schedules "seeded" and triggered
  - Printed paper schedules/maps for October work orders
  - 100% mobile since November



## **Cityworks in the Field - Collection Systems**





## **Treatment Plant Implementation Ongoing**

- Treatment Plant "soft start" late January 2017
  - Implementation ongoing
  - Maintenance shops use mixture of iPads and desktops to access Cityworks



### **Woolpert Cityworks Enhancements**

- Woolpert built automated "integrations" to pull data from:
  - Dynac SCADA equipment runtimes
  - SunGard parts and materials fulfilled by our Material Services warehouse



#### **Cityworks for Treatment Plant**

Cit	tyworks	Inbox	Designer 👻 Sen	vice Request	← Work O	rder 👻 Asset S	iearch 👻	>> Search.		<b>L</b> [
88	Work Order	🗃 Open Sel	ected 🔁 Open In ELM	🗿 Calendar	🗿 Map View	WO Frequency	🔟 Data 👻	₩ Map 👻	C Refresh	
Drag	a column hea	der and drop i	t here to group by that col	umn						
6	WorkOrderld	Entity Type	Description			Status	Submit To	Proj Start Date	Actual Start	Sh
0	369872	TPPUMP	PDM Influent Pump 500 Hour			CANCEL	Botelli, Don	3/20/2017 7:58 AJ	d.	M
0	371126	TPPUMP	Troubleshoot/Repair			CLOSED	Ford, Thomas	2/7/2017 5:32 AM	2/8/2017 7:00 AM	M
0	371234	TPPUMP	Troubleshoot/Repair			CANCEL		8/2/2016 1:01 PM		M
0	371258	TPPUMP	PM SCB OCU Scrubber Ci	inculation Pump	6 Month	INITIATED		6/24/2017 12:00 8	M	M
63	373733	TPPUMP.	PDM Clarifier Sump Pump	p 1000 Hour		CANCEL		2/11/2017 11:55 8	M.	M
	374277	TPPUMP	PM Clarifier Soum Pump	1 Year		CLOSED	Nicolaus, Jon	10/23/2016 12:00	PM 2/18/2017 12:00 PM	I M
8	374807	TPPUMP	PDM Clarifier Sump Pump	p 1000 Hour		CANCEL		2/17/2017 11:55 9	M	M
0	374819	TPPUMP	Troubleshoot/Repair			CLOSED	Sullivan, Sean	2/20/2017 9:37 98	4 2/20/2017 12:00 PM	t EL
10	375234	TPPUMP	PDM Utility Water Pump 1 Year			INITIATED.		11/28/2017 12:00	AM	M
1	375247	TPPUMP	PM UV Chemical Room a	nd Equip 1 Year		INITIATED		12/5/2017 12:00 4	M	M
0	375253	TPPUMP	PM Aer Condenser Hogger Pump 1 Year			INITIATED		12/11/2017 12:00 AM		M
	375261	TPPUMP	PM Turnaround Wet Scrubber Spray Pump			INITIATED		12/21/2017 12:00 AM		М
8	375269	TPPUMP	PM Tumaround Wet Scrubber Spray Pump			INITIATED		12/27/2017 12:00 AM		M
8	375274	TPPUMP	PM Turnaround Wet Scrubber Spray Pump			INITIATED		12/27/2017 12:00 AM		
61	375901	TPPUMP	PM FE Sample Booster Pump 1 Week			CLOSED	Serrato, Paul	2/23/2017 12:00 /	M 3/2/2017 12:00 PM	M
0	375918	TPPUMP	Troubleshoot/Repair		CLOSED	Ford, Thomas	2/27/2017 5:48 Al	4 3/2/2017 12:00 PM	M	
	377608	TPPUMP	PDM South West RAS Pur	mp 1 Year		INITIATED		3/13/2018 12:00 9	M	M
U	377626	TPPUMP	Troubleshoot/Repair			CLOSED	Martinez, Bernard	3/2/2017 5:57 AM	3/2/2017 12:00 PM	М
0	378152	TPPUMP	Troubleshoot/Repair			CLOSED	Serrato, Paul	3/6/2017 9:04 AM	3/6/2017 12:00 PM	M
1	378658	TPPUMP	Centrifugal Pump Condition Inspection			CLOSED	Botelli, Don	3/22/2017 12:00 4	M 4/8/2017 9:30 AM	M
0	278996	TPPUMP	PM Recycle Press Pumps Inst 1 Year			CLOSED	Jaschek, Chad	5/3/2017 12:00 Al	6/20/2017 2:09 PM	IN
	379099	TPPUMP	Troubleshoot/Repair			ON HOLD	Ford, Thomas	3/31/2017 11:09 4	M 3/31/2017 7:00 AM	М
	269631	TPPUMP	PDM WAS Pump 1 Year			INITIATED		1/25/2018 10:22 /	M	M
	368776	TPPUMP	PDM Influent Pump 500 Hour			CLOSED	Derrick, Dewayne	1/30/2017 12:57 8	M 3/3/2017 7:00 AM	М
8	358780	TPPUMP	PDM Influent Pump 500 Hour			CLOSED	Martinez, Bernard	1/30/2017 12:57 9	M 4/18/2017 12:30 PM	M N
	369480	TPPUMP	PM Infl Pump 5 Function Test 1 Month			CLOSED		1/24/2017 8:00 Pt	4/17/2017 12:00 PM	1 0
9	369511	TPPUMP	PM Waste Oil Pump 1 Month			CLOSED	Botelli, Don	1/26/2017 12:00 9	M 2/10/2017 12:00 PM	t M
	369524	TPPUMP	PDM Clarifier Sump Pump	p 1000 Hour		CANCEL		1/30/2017 11:55 8	M	M
0	370440	TPPUMP	Paint			CLOSED	Griffis, Jimmy	1/31/2017 1:00 PM	1/27/2017 6:00 AM	M
	370447	TPPUMP	Paint			CLOSED	Griffis, Jimmy	1/31/2017 1:39 Pt	A 2/2/2017 6:00 AM	M
6	371274	TPPUMP	Install			ON HOLD		2/7/2017 3:25 PM		EL
0	371297	TPPUMP	Centrifugal Pump Conditi	ion Inspection		CLOSED	Ford, Thomas	2/8/2017 7:42 AM	2/8/2017 9:00 AM	M
10										,



Legend Selection - Navigation - Base Maps Bookmarks Measure Routing Locate Redline Create Activity Layer Search Heat Maps Data View





Page 1 of 1, items 1 to 515 of 515.

AND THE R. P. W.

#### What Should Our GIS-Centric Operation Look Like?

- ✓ GIS will be the single authoritative asset repository
- ✓ GIS data quality will be improved
- Custom programming will be reduced or eliminated
- ✓ Web GIS will run on any platform/browser
- Asset Management System (AMS) will integrate directly with GIS platform
- Maintenance crews will access AMS on mobile devices
   Enable risk-based long-term asset management





**Adding Supporting Systems** 




#### Sewer Collection System CCTV Inspection/Condition Assessment

- Had mixture of WinCan and GraniteXP systems
- Central San chose to replace both with ITpipes
  - Configurable/customizable user interface
  - Syncing with centralized ITpipes databases, GIS, and Cityworks
  - Web access to inspection information, photos and videos
- Migrating all Wincan & GraniteXP data into new ITpipes system



## **ITpipes in Action**







#### Sewer Collection System Hydraulic Capacity Modeling

- Sewer Network Analysis Program (SNAP)
  - Custom-built VBA application running inside ArcMap
  - Stored each model in Microsoft Access databases
- Needed a dynamic model
  - Simulate changes in flow rates throughout a 24-hour period
  - Account for travel time of water through collection system
  - Evaluate how and when operational activities might trigger an SSO
    - Plugging a pipe to perform maintenance/repair/replacement
  - Simulate pumping station operation under various conditions
  - Evaluate proposed new property development and increased inputs



## New Hydraulic Capacity Model

- Selected InfoWorks ICM<sup>®</sup> SE by Innovyze<sup>®</sup>
- Hired RMC Water and Environment to model and evaluate capacity of backbone trunk sewers (10" and larger)
  - Identified 20 potential wet weather capacity issues
  - No capacity improvements required to accommodate estimated 20-year population growth



## **Additional Asset Management Components**

- Currently evaluating options for:
  - Underground Service Alert request management
    - Integration with Cityworks to initiate service requests/work orders
  - Automatic Vehicle Location (AVL)
    - Integration with Cityworks to retrieve vehicle diagnostic telemetry and trigger PM and troubleshooting work orders





#### **Enabling Risk-Based Asset Management**

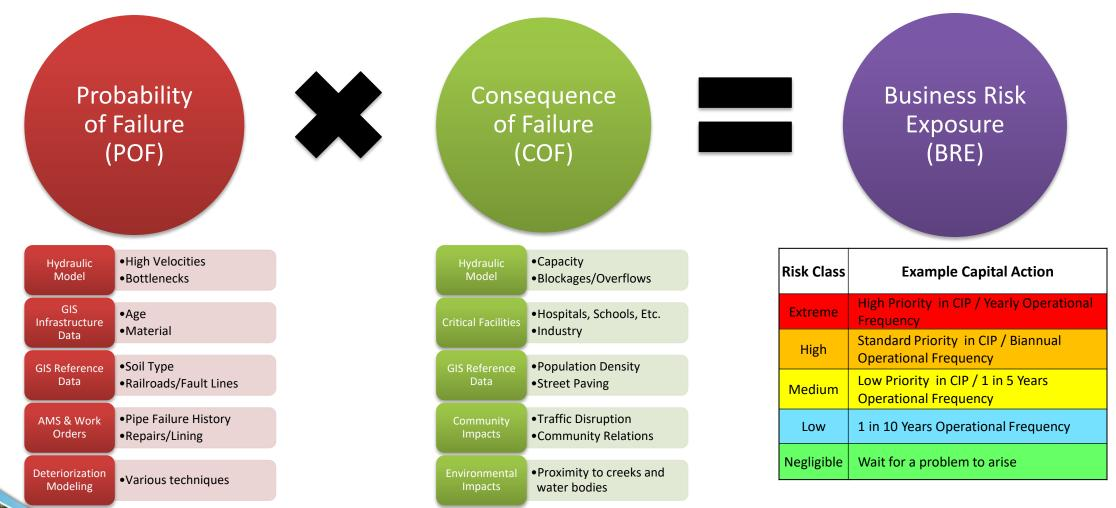


## **Risk Assessment and Capital Planning**

- 20-Year Comprehensive Wastewater Master Plan (CWMP)
- Selected InfoMaster<sup>®</sup> by Innovyze<sup>®</sup> for risk modeling and capital improvement project planning
- Hired Carollo Engineers, Inc. to prepare CWMP and help set up risk model



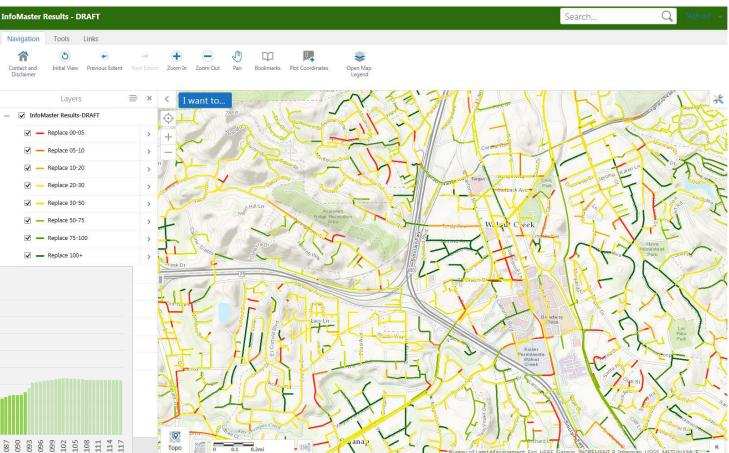
## **Calculating Risk for Collection System Assets**





#### **Risk-Based, Long-Term Collection System Capital Improvement Prioritization**

Period	Cost (\$M)	Mileage	
0-5 Years	\$99	38	
5-10 Years	\$180	42	
10-20 Years	\$441	184	
20-30 Years	\$724	281	
30-50 Years	\$1,156	403	
50-75 Years	\$575	206	
75-100 Years	\$808	276	

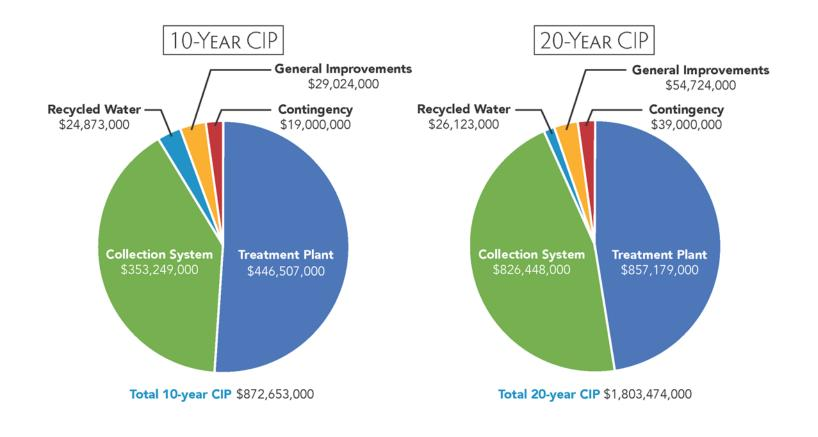






Contact and

## **Comprehensive Wastewater Master Plan**



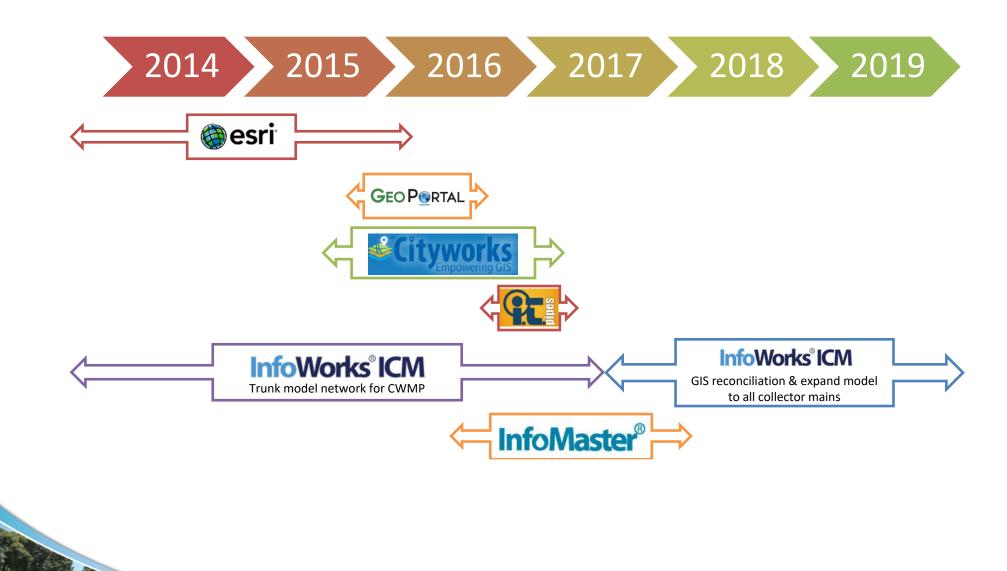


#### What Should Our GIS-Centric Operation Look Like?

- ✓ GIS will be the single authoritative asset repository
- ✓ GIS data quality will be improved
- Custom programming will be reduced or eliminated
- ✓ Web GIS will run on any platform/browser
- Asset Management System (AMS) will integrate directly with GIS platform
- ✓ Maintenance crews will access AMS on mobile devices
- Enable risk-based long-term asset management

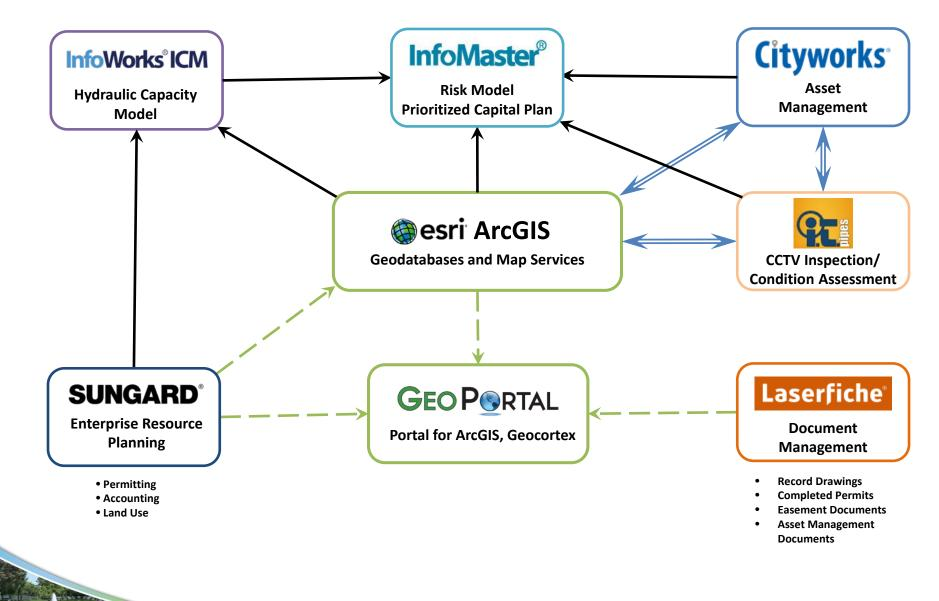


#### **Implementation Timeline**





#### **GIS-Centric Asset Management**






## Summary

- Central San has become more effective and resilient by implementing
  - A modern, robust GIS leveraging the Esri ArcGIS platform,
  - A highly available and accessible GIS-centric AMS combining Cityworks, ITpipes, and other work management systems
  - A dynamic hydraulic capacity model using InfoWorks ICM<sup>®</sup>
  - A risk-based long-term capital improvement planning system using InfoMaster<sup>®</sup>
- All of which helped in developing our 20-year CWMP and continuing to responsibly manage our assets



# Thank you!



- Contact Information:
  - Carl Von Stetten
  - Email: <u>cvonstetten@centralsan.org</u>
  - Web: <u>http://www.centralsan.org</u>
  - Twitter: <u>@cfvonner</u>

Spatial Community Slack Team:

https://thespatialcommunity.slack.com/ signup: http://thespatialcommunity.org/

- More information on our 20-Year CWMP:
  - http://bit.ly/CentralSanCWMP

