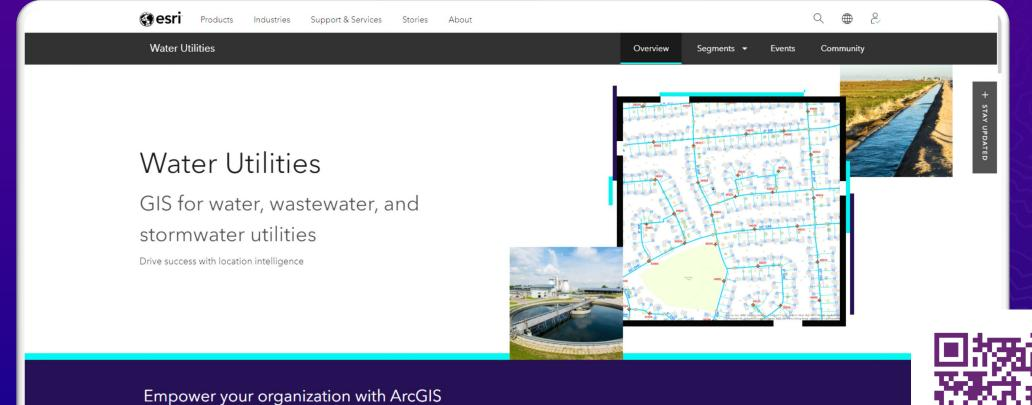
Esri Web Sites



ArcGIS is an extensive information system that enables modernization of workflows with easy-touse applications for the field and office. Strengthen your organization with smart water solutions that will increase efficiency and provide insight for decision-makers.

Esri Water Utilities Community

- Connecting with industry professionals
- Online Q&A
- Blogs
- Videos
- Technical documents



Stay Connected with Esri's Water Team

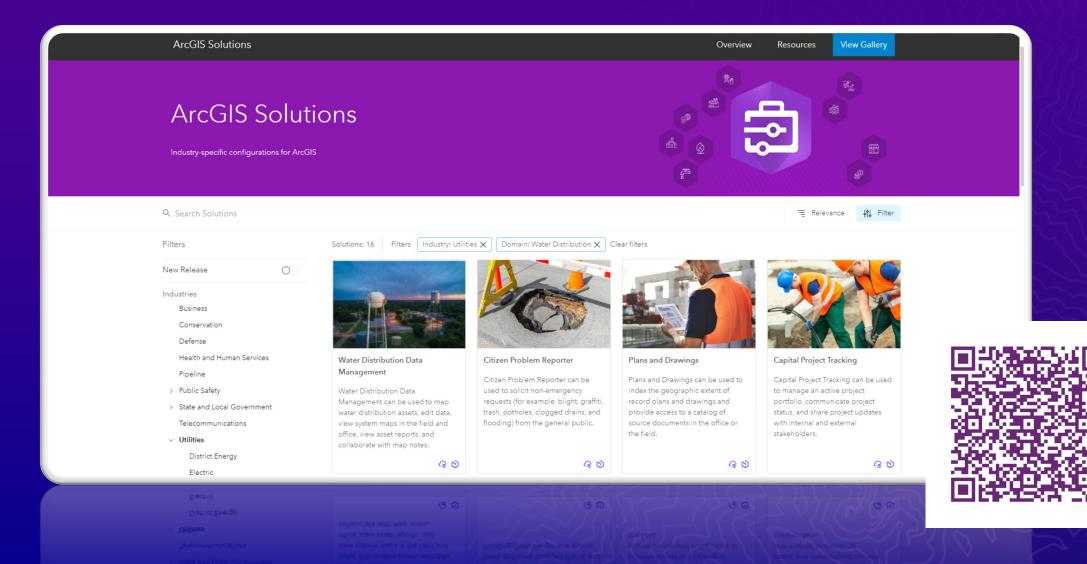




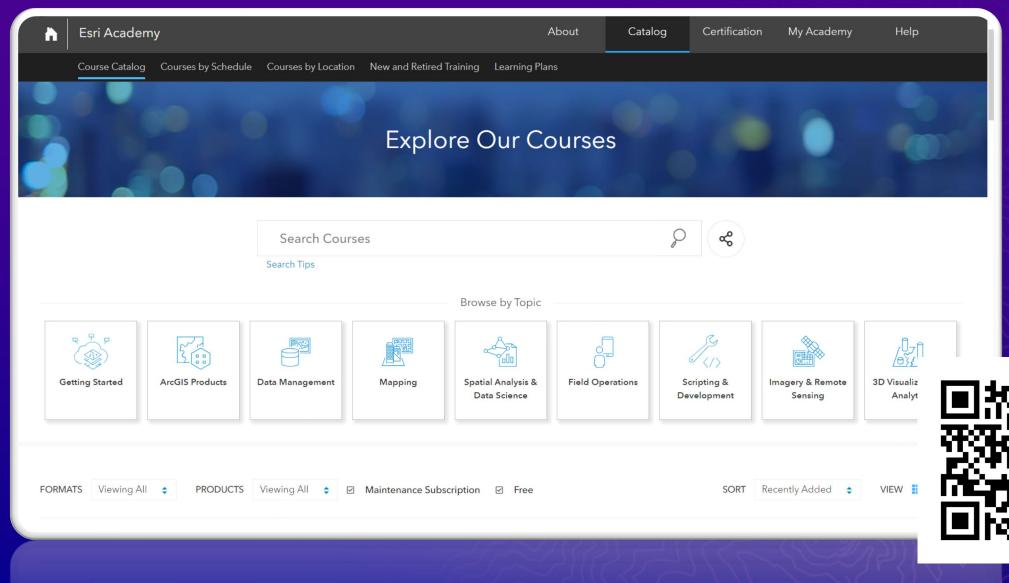


Esri Water eNewsletter

Esri Solutions for Water Utilities



Training



Partners

Esri Partners

Overview Our Partners 🔻 Become a Partner

er Find a Par

Esri Partners Unlock the full potential of

GIS

Discover a global ecosystem of partners delivering GIS and location intelligence



Become a partner \rightarrow



UC 2023 Water Utilities Flier



Water Utilities Events and Activities

The Esri User Conference has many presentations and events with hundreds of topics covered. To help you find your way to the Water Utilities sessions and events, we have prepared a more focused agenda.

Utilities Showcase (Water, Wastewater, Stormwater, Water Resources)

Visit the Utilities Showcase in the Expo to connect with industry experts and learn about Esri partner solutions and services.

Esri UC Expo Hours	Tuesday, July 11 Wednesday, July 12 Thursday, July 13	9:00 AM-6:00 PM 9:00 AM-6:00 PM 9:00 AM-4:00 PM	SDCC, Halls A/B/C/D SDCC, Halls A/B/C/D SDCC, Halls A/B/C/D
Water Utilities Meetup		Water Team Social	
Join Water Industry professionals for a half day of GIS focused discussion.		Get to know the Esri Water Team and professionals from water, wastewater, stormwater, and water resources.	
Sunday, July 9		Wednesday, July 12	
1:00 pm-4:30 pm • TBD		6:00 рм-8:30 рм • Marriott Marquis, Marina Terrace	
Tuesday, July 11 11:30 AM - 12:30 PM Floo Wednesday, July 12	Flood Hazards SIG: Preparedness and Response Water Utilities SIG: Next Generation Network Management		SDCC Hall GH - Room G
11:30 AM - 12:30 PM Wate	er Utilities SIG: Next Generation N	Vetwork Management	SDCC Hall GH - Room H
11:30 AM - 12:30 PM Wate Thursday, July 13	er Utilities SIG: Next Generation N er Resources SIG: Hydro Feature		
11:30 AM - 12:30 PM Wat Thursday, July 13 11:30 AM - 12:30 PM Wat		Extraction	SDCC Hall GH - Room H
11:30 AM - 12:30 PM Wat Thursday, July 13 11:30 AM - 12:30 PM Wat 11:30 YM - 15:30 БИ МИ	er Resources SIG: Hydro Feature	Extraction	SDCC Hall GH - Room H SDCC Hall GH - Room E



UC 2023: Infrastructure Story Map



A Guide to Esri UC 2023 | Infrastructure

To help you navigate and plan your Esri UC experience. July 10-14, 2023 | San Diego, CA.

🖈 û

Esri Infrastructure Team



UC 2023 Indoors Map

